

Team Members:
Emani Brinkman
Emma Duncan
Brady Hill
Connor Johnson
Steven Stilianos
Sepehr Yadollahi

Design Specialists:
Farnaz Fatahi
Lina Sakahi Antonio Vasquez
Alejandro (Alex) Olmos Mares

Community Partners:

Matt Brooke

Karen Rowan

Faculty Advisors:
Travis Kraus
Dr. Lucie Laurian
Dr. Scott Spak

Alumni Mentor: Adam Plagge






School of Planning and Public Affairs

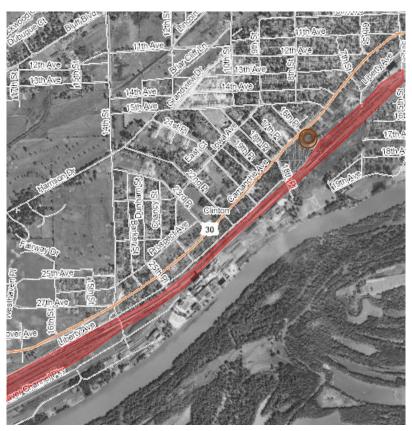




History

Liberty Square has undergone significant change, but many of the area's core characteristics remain








1930s 1950s 2021



City of Clinton Comprehensive Plan

Goals for Liberty Square outlined within Clinton's Comprehensive Plan



GOAL 1

Stimulate Economic Development

GOAL 2

Create High Wage and High-Quality Jobs



GOAL 3

Create a Plan for Redevelopment Investment

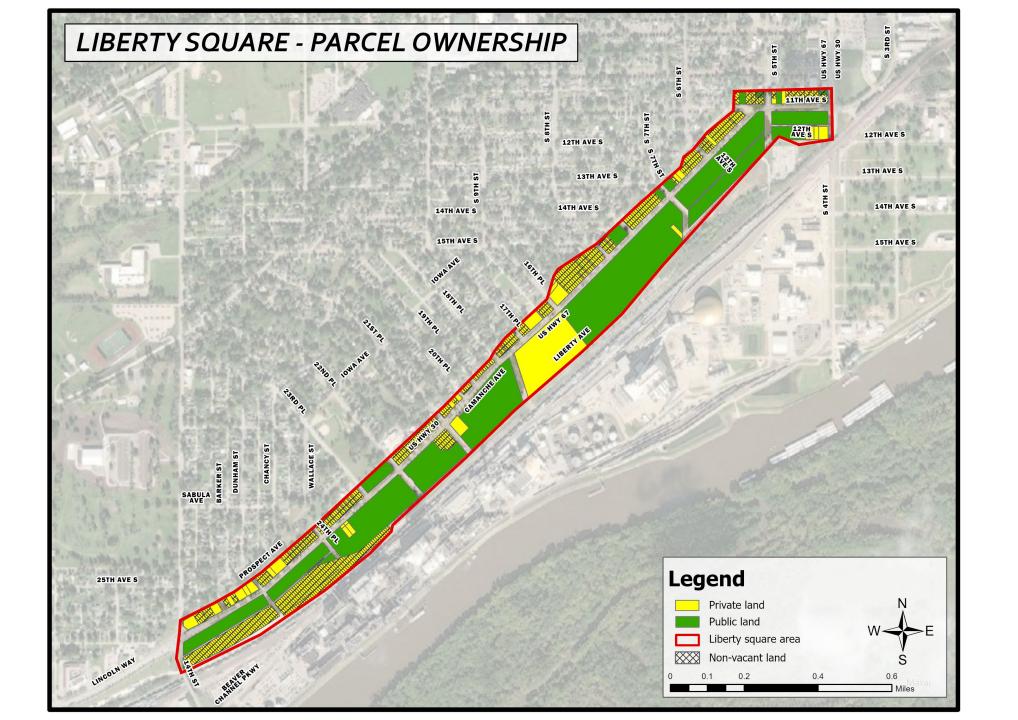
GOAL 4

Create a Redevelopment Plan for Liberty Square

GOAL 5

Integrate Sustainable Development Practices






Views from Liberty Square









Strengths



High traffic

Visibility

Existing infrastructure

Proximity



Weaknesses




Noise, odor, aesthetics

Highway median

Zoning ordinance

Conflicting visions



Opportunities




Economic opportunities

Welcome way

Historical center

Environmental aesthetics



Threats



Declining population

Market trends

Downtown



Liberty Square Survey



















Engaging the Public









Most Desired Land Uses

#1 Culture / Heritage / Community*



(Tie) #2 Walkable / Active / Gathering Space*

(Tie) #2 Recreational / Entertainment / Family-Friendly*



Survey Findings

Values

Outcomes

Environmental Practices

Increasing Jobs

Economic Resilience

Bettering the Environment

Design Layout & Aesthetics

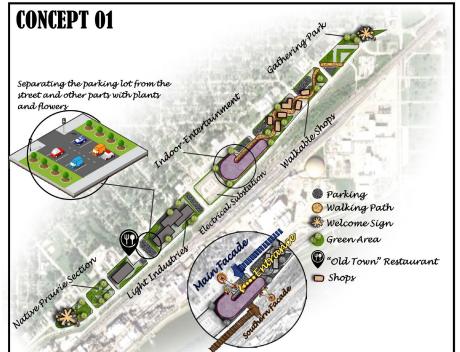


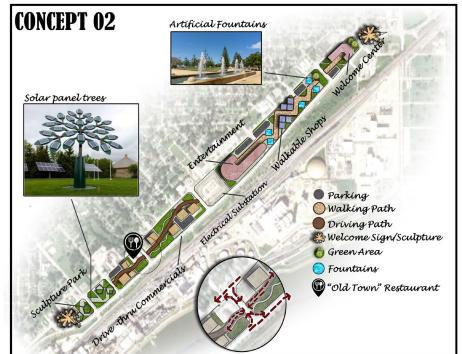
Land Use Development Matrix

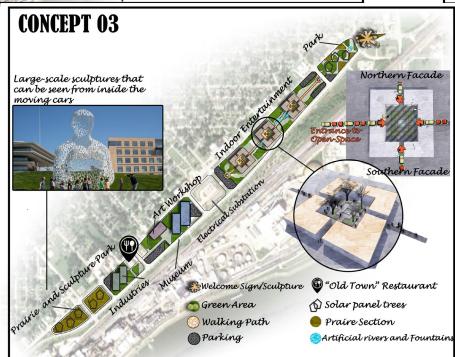
- Divides Liberty Square into 5 distinct areas
- The development possibilities of each area were analyzed in respect to our survey results
- Short term, long term, and unadvisable uses were created for each area

















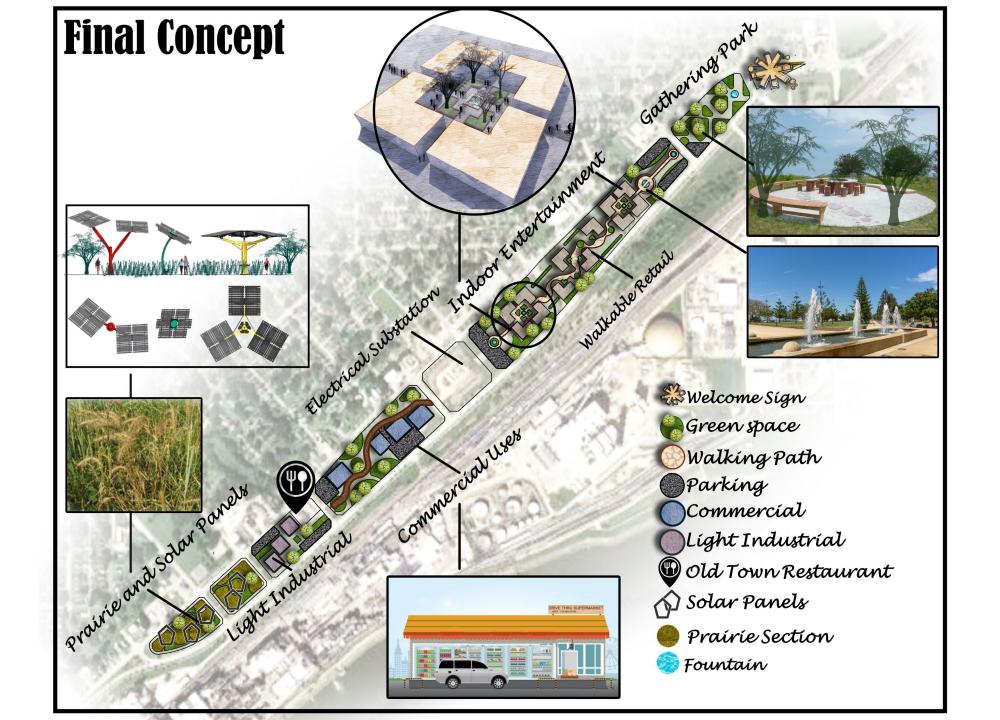









































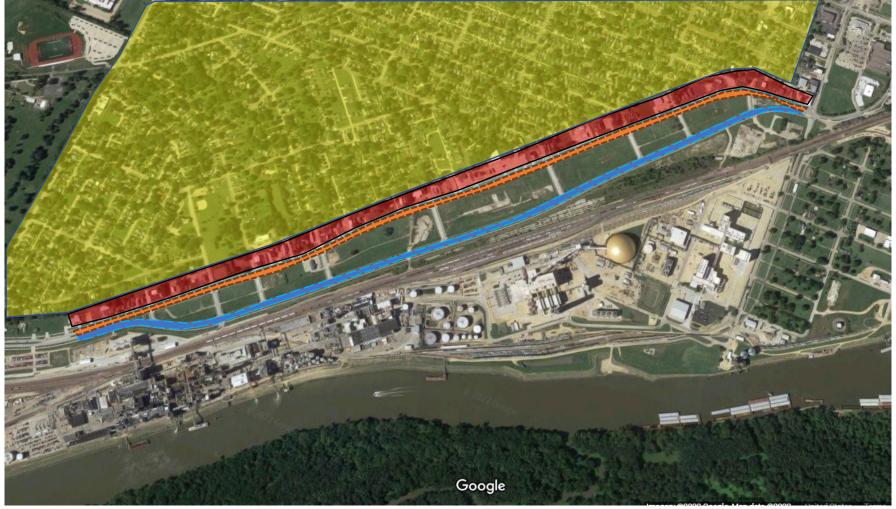


Transportation





Transportation





Transportation

Camanche Avenue Vision:







Southwest Liberty Square Entryway:



Northeast Liberty Square Entryway:



Additional Recommendations







Implementation

First Steps:

- Work with ECIA to develop new zoning requirements
- Submit grant proposal to Iowa DNR for designated natural prairie
- Implement Welcome Signage
- Underground power lines

Next Step:

 Work with Grow Clinton to kick-start private development







39

Thank You!

University of Iowa

Dr. Lucie Laurian, Professor and Director

Dr. Scott Spak, Associate Professor

Travis Kraus, Associate Professor of Practice and

Director, Iowa Initiative for Sustainable

Communities

Steven Spears, Associate Professor of Instruction

Farnaz Fatahi, Design Specialist

<u>Alumni Mentor</u>

Adam Plagge, Economic Development Manager, City of Johnston

City of Clinton

Matt Brooke, City Administrator

Karen Rowan, BNS Operations Director

Jason Craft, City Engineer

Grow Clinton

Andy Sokolovich, President and CEO

East Central Intergovernmental Association

Daniel Fox, Senior Planner

Chris Wessein, Planner I

University of Queretaro

Lina Sakahi Antonio Vasquez, Graduate Student Alejandro (Alex) Olmos Mares, Graduate Student

We appreciate any questions you have!

