BONDURANT, IOWA

Managing Rapid Growth Lessons Learned from Comparable Communities

PRESENTED BY:

Elizabeth, Cate, Delaney, Natalie, and Ryan PRESENTED TO:

The City of Bondurant



Over the past 10 years the population of Bondurant, IA has increased by **91%**.

Background on Bondurant



LOCATION

-Polk County, Iowa
-20 minutes outside of
the state capital: Des
Moines, IA



POPULATION

-Current population: 8,035
-9.1% increase from 20202021 (7,365 to 8,035)
-doubled in size over the past
10 years



DAYTIME POPULATION

-4,723 persons arrive or leave the community of Bondurant daily for work, retail or entertainment

Background on Bondurant



LOCATION

- -Polk County, Iowa
- -20 minutes outside of the state capital: Des Moines, IA



POPULATION

-Current population: 8,035
-9.1% increase from 20202021 (7,365 to 8,035)
-doubled in size over the past
10 years



DAYTIME POPULATION

-4,723 persons arrive orleave the community ofBondurant daily for work,retail or entertainment

Background on Bondurant



LOCATION

- -Polk County, Iowa
- -20 minutes outside of the state capital: Des Moines, IA



POPULATION

-Current population: 8,035
-9.1% increase from 20202021 (7,365 to 8,035)
-doubled in size over the past
10 years



DAYTIME POPULATION

-4,723 persons arrive or leave the community of Bondurant daily for work, retail or entertainment

Current State of the Issues



COMMUNITY FEEL

- -Pawtocka Dog Park
- -City Park
- -Collision Soccer Park



LAND USE AND ZONING

- -59.5% Agriculturally zoned
- -7.4% light industrial zoning
- -13.5% low-density residential
- -.5% high-density housing
- -.4% medium-density housing



HOUSING STATISTICS

- -90% Homeownership
- -10% rent
- -20% higher rates of homeownership than Iowa average

Current State of the Issues



COMMUNITY FEEL

- -Pawtocka Dog Park
- -City Park
- -Collision Soccer Park



LAND USE AND ZONING

- -59.5% Agriculturally zoned
- -7.4% light industrial zoning
- -13.5% low-density residential
- -.5% high-density housing
- -.4% medium-density housing



HOUSING STATISTICS

- -90% Homeownership
- -10% rent
- -20% higher rates of homeownership than Iowa average

Current State of the Issues



COMMUNITY FEEL

- -Pawtocka Dog Park
- -City Park
- -Collision Soccer Park



LAND USE AND ZONING

- -59.5% Agriculturally zoned
- -7.4% light industrial zoning
- -13.5% low-density residential
- -.5% high-density housing
- -.4% medium-density housing



HOUSING STATISTICS

- -90% Homeownership
- -10% rent
- -20% higher rates of homeownership than Iowa average

Best Practices

Ankeny, IA



Nodes

- -Medium density housing
- -Higher density housing
- -Mixed use development and new businesses

Forest City, IA



Winnebago Corp.

- -Influx of workers from Winnebago
- -New market rate complex
- -2018

Arlington, VA



Amazon

- -2 billions dollars promised for 20,000 units
- -Launched in 2021
- -22% increase in long-term committed multifamily affordable housing stock

Best Practices

Ankeny, IA



Nodes

- -Medium density housing
- -Higher density housing
- -Mixed use development and new businesses

Forest City, IA



Winnebago Corp.

- -Influx of workers from Winnebago
- -New market rate complex
- -2018

Arlington, VA



Amazon

- -2 billions dollars promised for 20,000 units
- -Launched in 2021
- -22% increase in long-term committed multifamily affordable housing stock

Best Practices

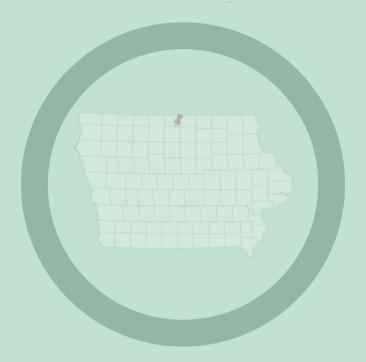
Ankeny, IA



Nodes

- -Medium density housing
- -Higher density housing
- -Mixed use development and new businesses


Forest City, IA



Winnebago Corp.

- -Influx of workers from Winnebago
- -New market rate complex
- -2018

Arlington, VA



Amazon

- -2 billions dollars promised for 20,000 units
- -Launched in 2021
- -22% increase in long-term committed multifamily affordable housing stock

Survey Residents



-Second fastest growing city in Iowa from 2000-2010

-9.12 mi² compared to Bondurant's 9.07 mi²

-Population as of 2020: 20,479



Community Survey

-Community perceptions and aspirations

-Partnered with Survey Monkey + DeNovo

-Reached 26,762 citizens (\$1.83 per address)

Survey Residents







Community Survey

-Second fastest growing city in Iowa from 2000-2010

-9.12 mi² compared to Bondurant's 9.07 mi²

-Population as of 2020: 20,479

-Community perceptions and aspirations

-Partnered with Survey Monkey

+ DeNovo

-Reached 26,762 citizens (\$1.83 per address)


Community Survey Questions:

- 1. Demographics (Age, gender, income)
- 2. Residential history in Bondurant
- 3. Current perceptions of Bondurant
- 4. Do you agree or disagree: "_______"?
- 5. Does this element add to the community identity?

Land Use and Zoning

- Encourage mix of employment, commercial and residential
- Downtown, Regional, Community and Neighborhood
- Create Parking Plan for Nodes

Cost Implications: Hire an experienced appraiser, or educate a local one on mixed-use developments



Land Use and Zoning

- Encourage mix of employment, commercial and residential
- Downtown, Regional, Community and Neighborhood
- Create Parking Plan for Nodes

Cost Implications: Hire an experienced appraiser, or educate a local one on mixed-use developments



xed-use street in Zionsville, IL with on-street parking and pedestrian traffic focus

Affordable Housing

: biggest lesson learned in North Liberty, Iowa



84.2%

of people working in Bondurant do not live in Bondurant

1 in 10

households do not have affordable housing





31 out of 150

new housing units each year should be valued at \$0-125k for income levels of \$0-44k

Affordable Housing

: biggest lesson learned in North Liberty, Iowa



84.2%

of people working in Bondurant do not live in Bondurant

1 in 10

households do not have affordable housing





31 out of 150

new housing units each year should be valued at \$0-125k for income levels of \$0-44k

Affordable Housing

: biggest lesson learned in North Liberty, Iowa



84.2%

of people working in Bondurant do not live in Bondurant

1 in 10

households do not have affordable housing





31 out of 150

new housing units each year should be valued at \$0-125k for income levels of \$0-44k

Next Steps



COMMUNITY FEEL

Organize an in-person meeting with key stakeholders to discuss survey partnerships & methods



LAND USE & ZONING

Organize in-person
meeting with key
stakeholders to
establish ideal node
types for each location



HOUSING NEEDS

Include number of planned affordable housing units needed yearly in Comprehenisve Plan

Next Steps



COMMUNITY FEEL

Organize an in-person
meeting with key
stakeholders to discuss
survey partnerships &
methods



LAND USE & ZONING

Organize in-person
meeting with key
stakeholders to
establish ideal node
types for each location



HOUSING NEEDS

Include number of planned affordable housing units needed yearly in Comprehenisve Plan

Next Steps



COMMUNITY FEEL

Organize an in-person
meeting with key
stakeholders to discuss
survey partnerships &
methods



LAND USE & ZONING

Organize in-person
meeting with key
stakeholders to
establish ideal node
types for each location



HOUSING NEEDS

Include number of planned affordable housing units needed yearly in Comprehenisve Plan

Questions?



TEAM

Elizabeth, Cate, Delaney, Natalie, and Ryan

THE CITY OF

Bondurant

THE UNIVERSITY OF IOWA

Public Policy

Work Cited

- Bondurant, IA. Data USA. (n.d.). https://datausa.io/profile/geo/bondurant-ia#housing
- Cleargov.com. (n.d.). https://cleargov.com/iowa/polk/city/bondurant/demographics
- "County, Amazon Partner to Preserve 1300+ Affordable Homes in Arlington." Official Website of Arlington County Virginia Government, www.arlingtonva.us/About-Arlington/Newsroom/Articles/2021/County-Amazon-Partner-to-Preserve-1300-Affordable-Homes-in-Arlington. Accessed 30 Nov. 2023.
- De Novo Marketing. (2019, October). Community Branding and Visioning for the City of North Liberty. northliberty.org. https://northlibertyiowa.org/wp-content/uploads/2021/05/Community-Identity-Final-Report.pdf
- Grubert, Emily. "How to do mail surveys in the digital age: A practical guide." Survey Practice, vol. 10, no. 1, 31 Dec. 2016, pp. 1–8, https://doi.org/10.29115/sp-2017-0002
- Hardy, Kevin. "No One Would Build Apartments, so This Iowa Town Did It on Its Own." The Des Moines Register, The Des Moines Register, 30 Mar. 2018, www.desmoinesregister.com/story/money/business/2018/03/30/rural-homes-housing-crisis-iowa-real-estate-market-forest-city/472268002/.
- North Liberty Comprehensive Plan. northlibertyiowa.org. (2023, February). https://northlibertyiowa.org/wp-content/uploads/2023/03/North-Liberty-Connected-to-Tomorrow-Comprehensive-Plan-approved-2023_02.pdf
- "Parks in Bondurant." Bondurant IA, www.cityofbondurant.com/parks-and-recreation/slideshows/parks-bondurant. Accessed 30 Nov. 2023.
- US About Amazon. (2023, January 4). Housing Equity. US About Amazon. https://www.aboutamazon.com/about-us/public-policy/housing-equity
- Chapter 3: Community Profile. cityofbondurant.com (2020). https://www.cityofbondurant.com/sites/g/files/vyhlif2841/f/uploads/chapter_3_-_community_profile.pdf
- Chapter 5: Housing + Neighborhoods. cityofbondurant.com (2020). https://www.cityofbondurant.com/sites/g/files/vyhlif2841/f/uploads/chapter_5_-housing_neighborhoods.pdf
- R. Rusnak, personal communication, October 9, 2023.
- J. Peterson, personal communication, November 21, 2023.
- Des Moines Area Metropolitan Planning Organization. (2013). The Tomorrow Plan. In https://dmampo.org/plan/the-tomorrow-plan/. Retrieved November 20, 2023, from https://dmampo.org/wp-content/uploads/2014/12/the-tomorrow-plan-full-document-pdf.pdf