CITY OF DUBUQUE STORMWATER CLIMATE ACTION PLAN

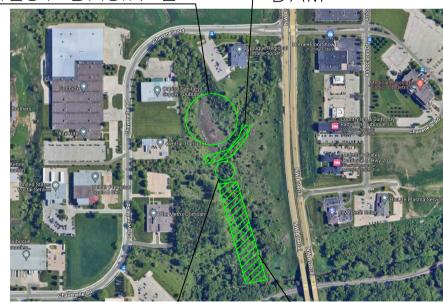
795 JULIEN DUBUQUE DRIVE DUBUQUE, IOWA 52003

PROJECT LOCATION MAP

TEST BASIN 2 - DAM



CORRIDOR



INDEX OF DRAWINGS

1.1	SPILLWAY	FRONT	VIEW
1.2	SPILLWAY	PROFILE	

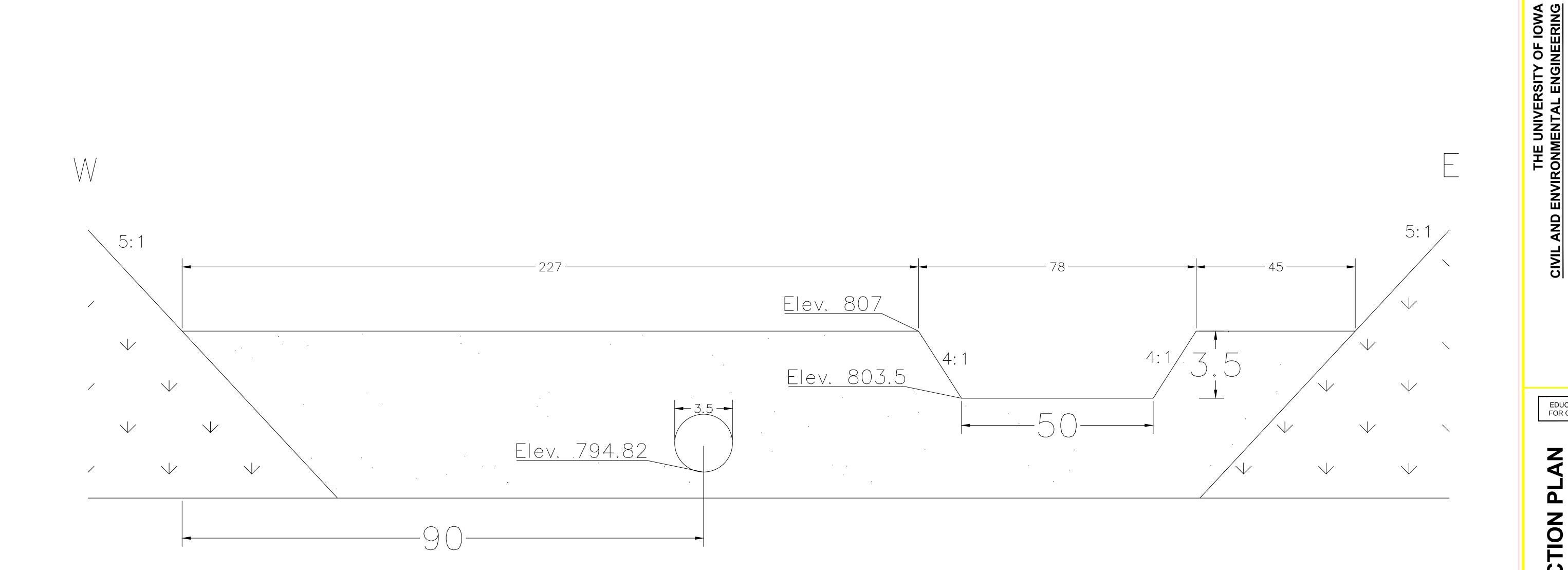
OUTLET

	_	_					
١	M	O	DΙ	FΙ	CA	١T	10

2.1	INLET DRAWINGS
2.2	INLET PROFILE
2.3	CONSTRUCTION SPECIFICATIONS

STREAM CORRIDOR MODIFICATION

3.1	CHANNEL SECTION SHEETS
3.2	CHANNEL PLAN AND PROFILE 1
3.3	CHANNEL PLAN AND PROFILE 2
3.4	TWO STAGE CHANNEL DESIGN



PROJECT: CEE: 4850

DATE: 4/3/24

DRAWN BY: TRH

REVISION:

4105 SEAMANS CENTER FOR THE INGINEERING ARTS AND SCIENCES 103 S CAPITOL ST IOWA CITY, IOWA 52242 PHONE: 319.335.5647

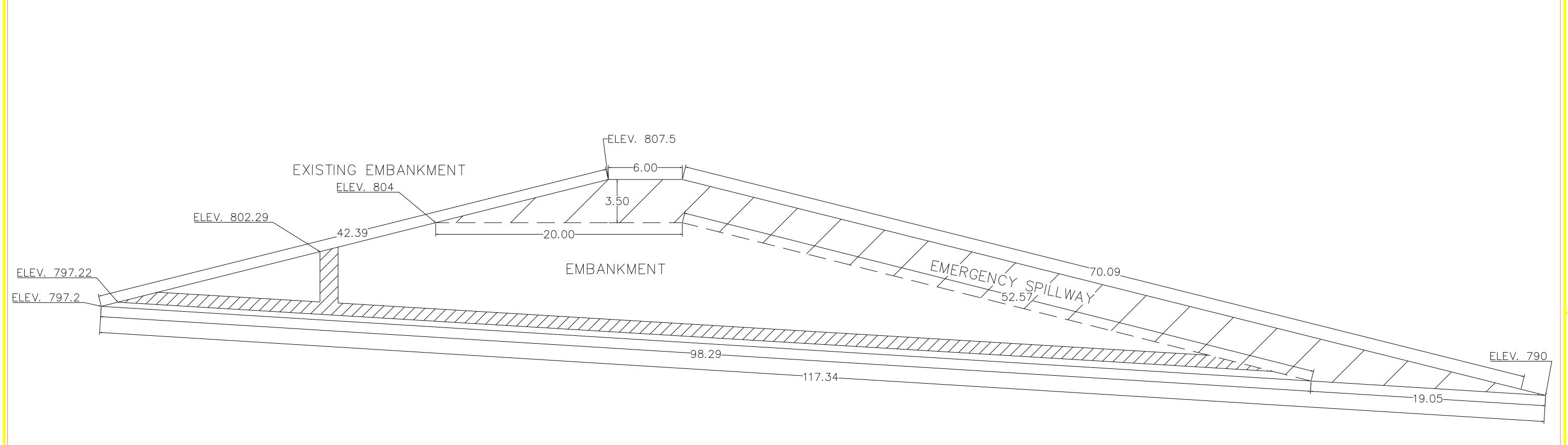
EDUCATIONAL - NOT FOR CONSTRUCTION

CLIMATE ACTION PLAN
795 JULIEN DUBUQUE DRIVE
DUBUQUE, IOWA 52003

SHEET NAME

SPILLWAY FRONT VIEW

SHEET NO.



CIVIL AND ENVIRONMENTAL ENGINEERING

4105 SEAMANS CENTER FOR THE
ENGINEERING ARTS AND SCIENCES
103 S CAPITOL ST
1040 STRAWN BY
105 S CAPITOL ST
1060 STRAWN BY
107 S CAPITOL ST
107 S CAPI

CEE: 4850

EDUCATIONAL - NOT FOR CONSTRUCTION

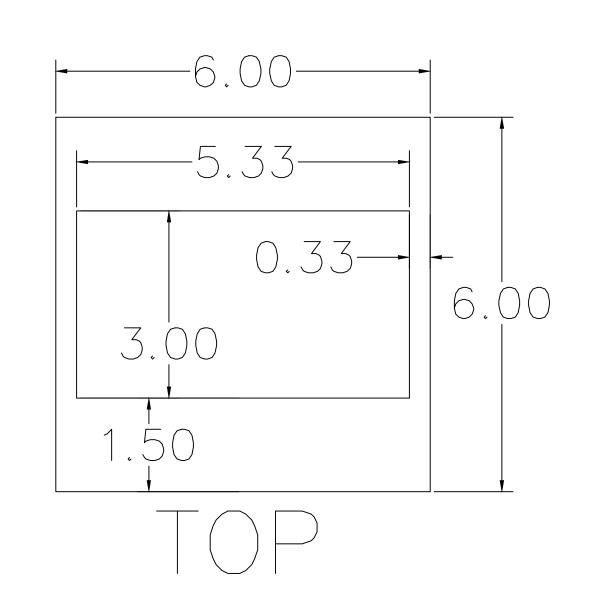
CLIMATE ACTION PLAN

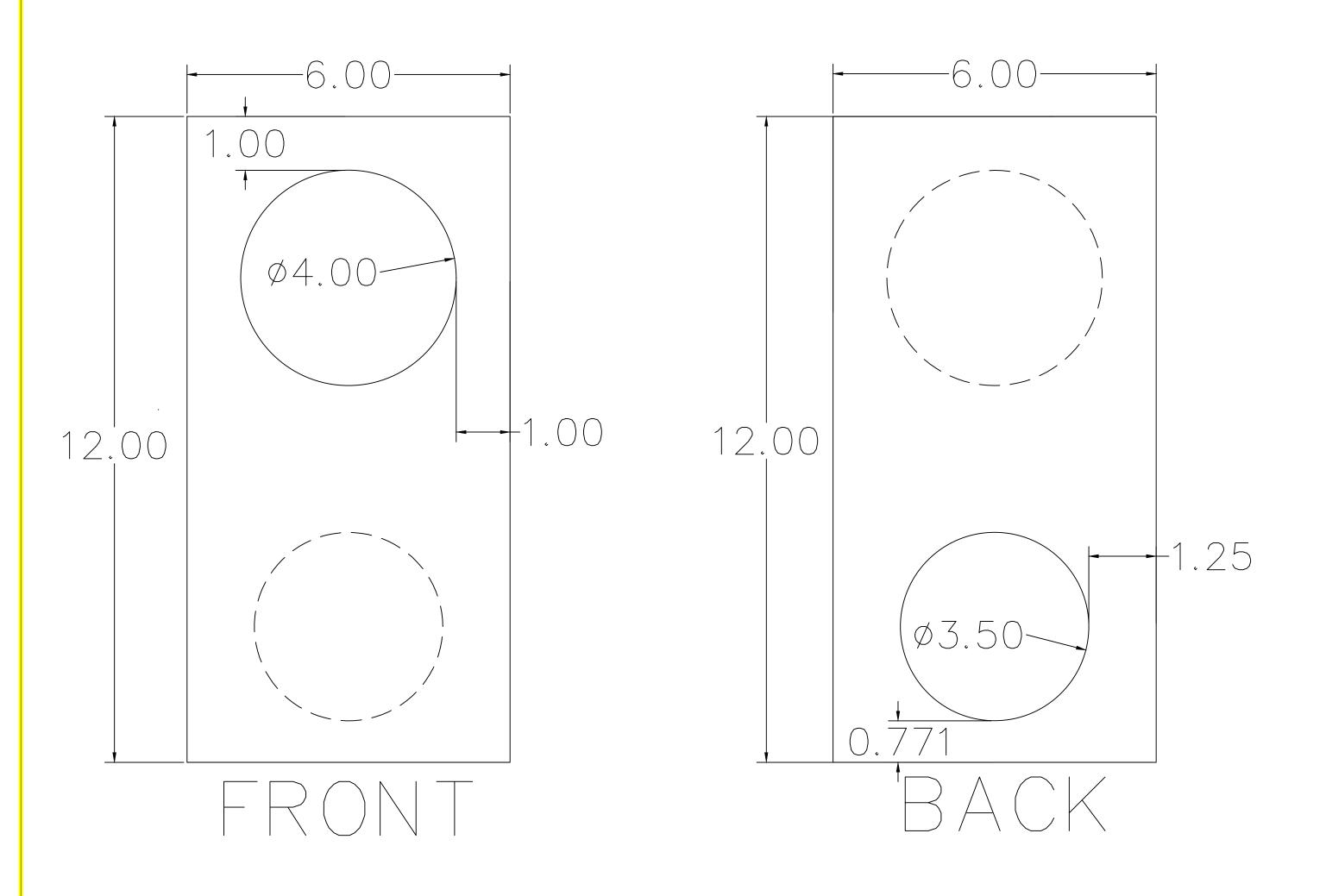
JULIEN DUBUQUE DRIV 3UQUE, IOWA 52003

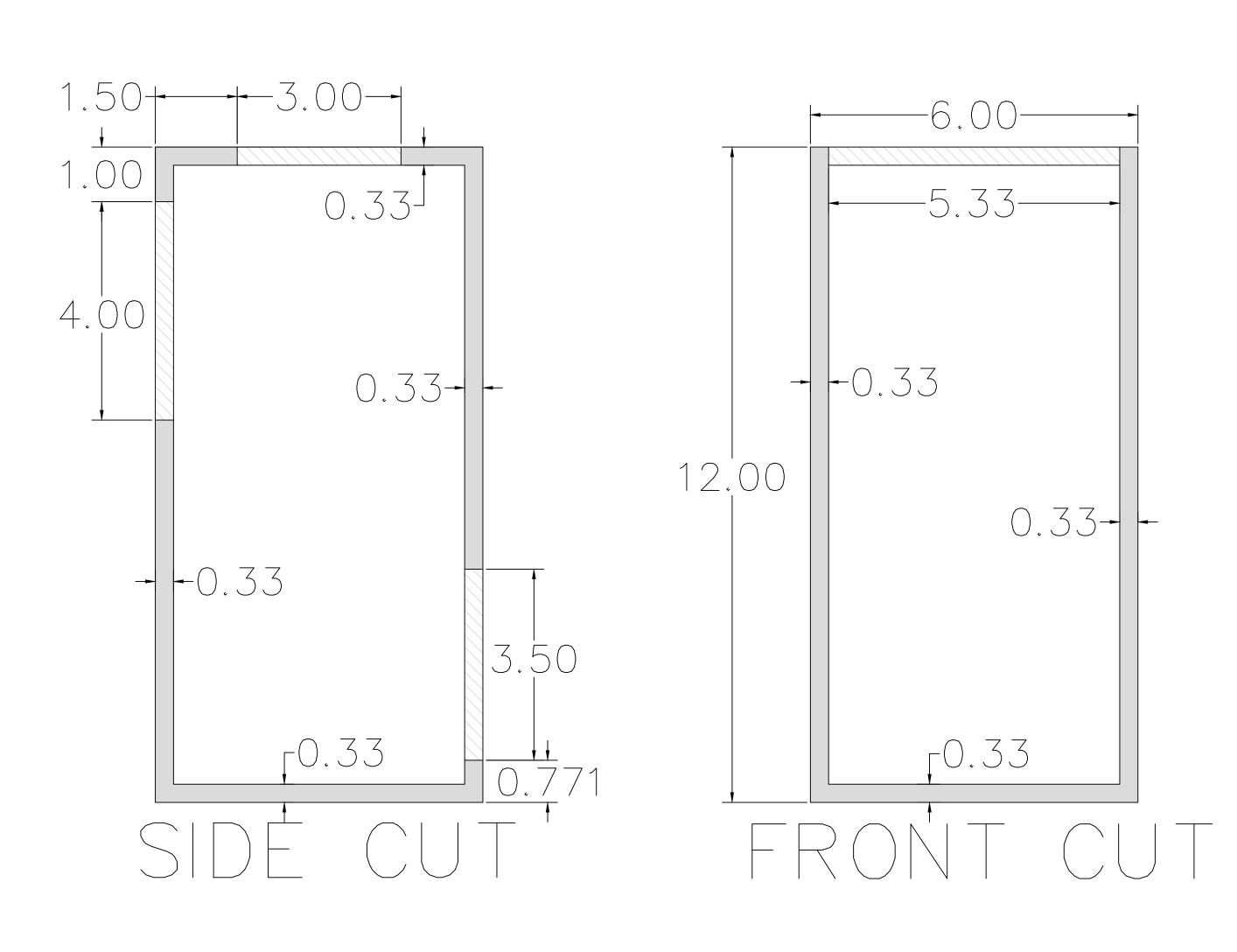
SHEET NAME

SPILLWAY PROFILE

SHEET NO.





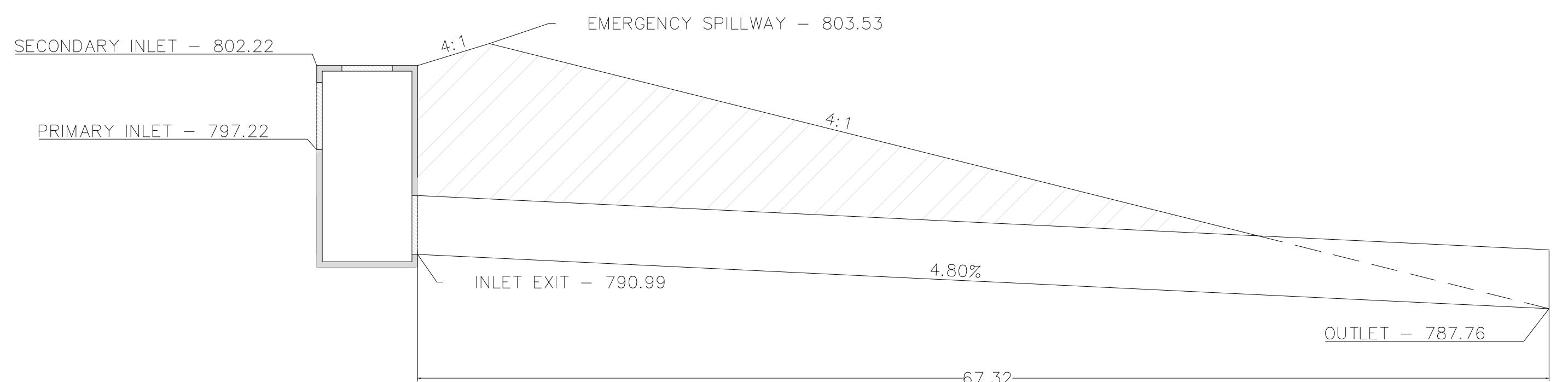


CEE: 4850 3/25/24 PROJECT: THE UNIVERSITY OF IOWA CIVIL AND ENVIRONMENTAL ENGINEERING EDUCATIONAL - NOT FOR CONSTRUCTION **CLIMATE ACTION PLAN** 795 JULIEN DUBUQUE DRIVE DUBUQUE, IOWA 52003

SHEET NAME

INLET

SHEET NO.



PROJECT: CEE: 4850

DATE: 3/25/24

DRAWN BY: MRK

REVISION:

CIVIL AND ENVIRONMENTAL ENGINEERING

4105 SEAMANS CENTER FOR THE
ENGINEERING ARTS AND SCIENCES
103 S CAPITOL ST
1044 52242
PHONE: 319.335.5647

EDUCATIONAL - NOT FOR CONSTRUCTION

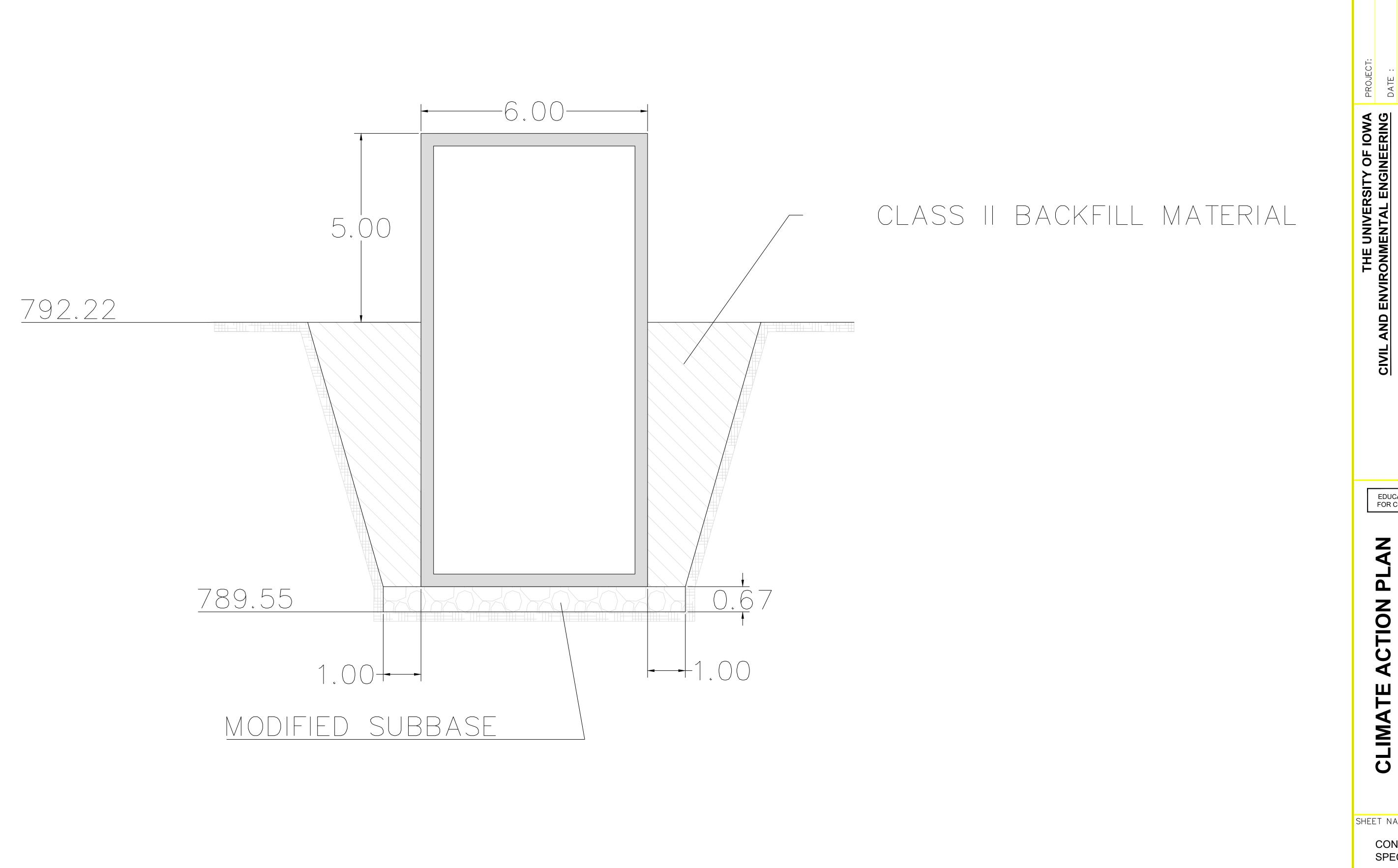
E ACTION PLA

CLIMATE

SHEET NAME

PROFILE

SHEET NO.



CEE: 4850

EDUCATIONAL - NOT FOR CONSTRUCTION

SHEET NAME

CONSTRUCTION SPECIFICATIONS

SHEET NO.



